

# **The 4th International Electronic Conference on Agronomy**



02-05 December 2024 | Online

## **Estimating Leaf Area Index of Wheat using UAV-Hyperspectral Remote Sensing and Machine Learning**



R. G. Rejith<sup>1,\*</sup>, Rabi N. Sahoo<sup>1</sup>, Rajeev Ranjan<sup>1</sup>, Tarun Kondraju<sup>1</sup>, Amrita Bhandari<sup>1</sup>, Shalini Gakhar<sup>2</sup> <sup>1</sup>Division of Agricultural Physics, ICAR-Indian Agricultural Research Institute (IARI), Indian Council of Agricultural Research, New Delhi 110012, India <sup>2</sup>International Rice Research Institute, New Delhi 110012, India \*Corresponding Author (Email: rejithrg01@gmail.com)

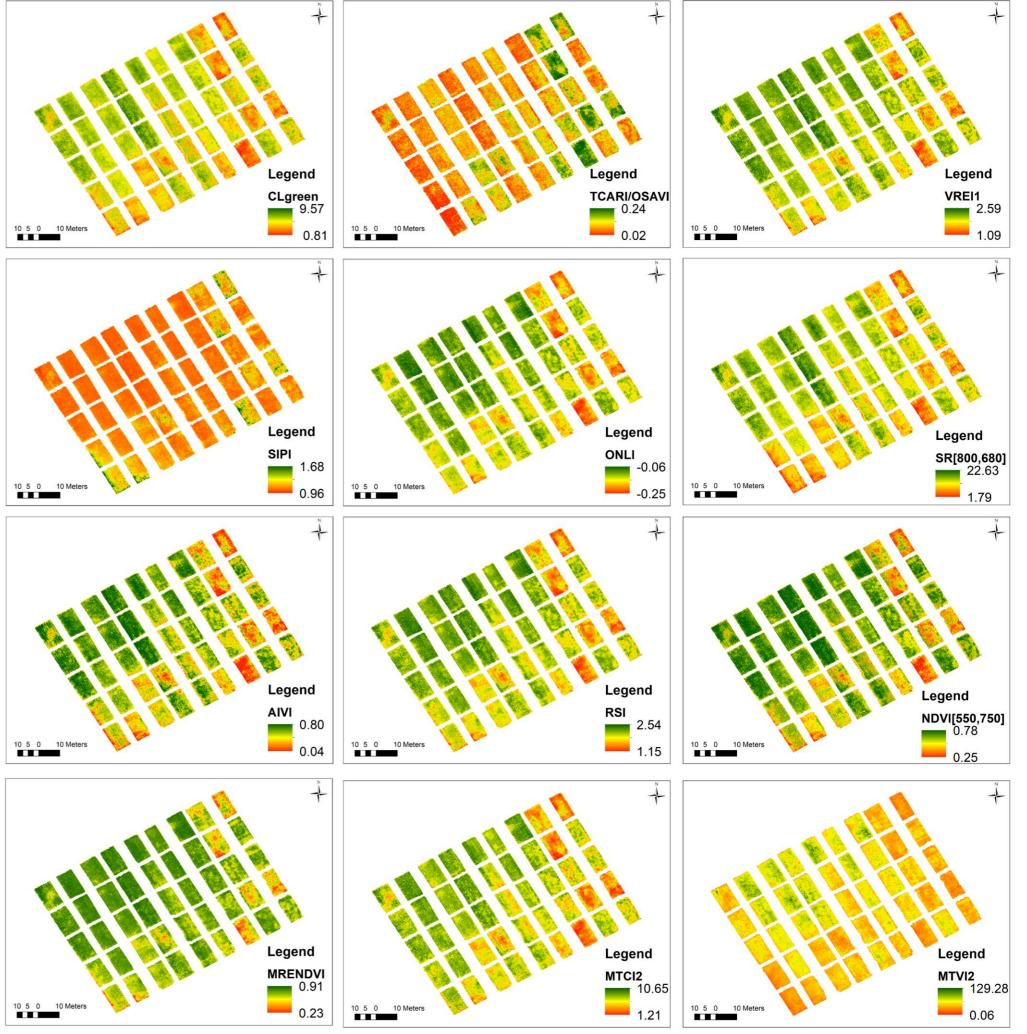


### **INTRODUCTION & AIM**

Hyperspectral remote sensing using Unmanned Aerial Vehicles (UAVs) provides accurate, near real-time, and large-scale spatial estimation of the Leaf area index (LAI), a very important crop variable used for monitoring crop growth. The objective of the present study is to estimate wheat LAI using high-resolution UAV-borne hyperspectral data with a spectral range of 400-1000nm and a spatial resolution of 4cm.

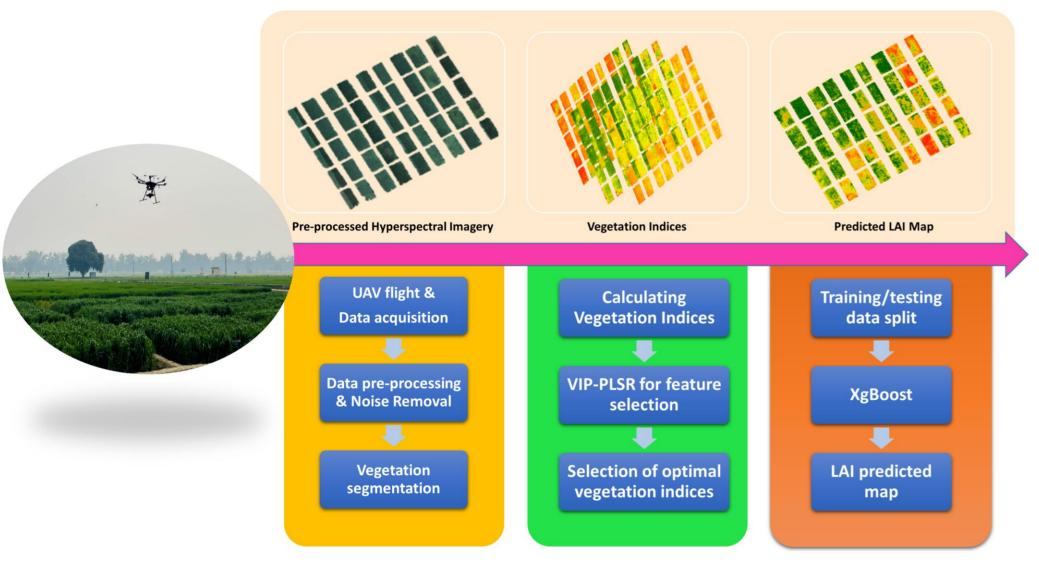
#### **RESULTS & DISCUSSION**

The twelve optimal vegetation indices with VIP scores above 1 were selected to develop the prediction model. On validated against the in-situ measured LAI values, the prediction model shows good accuracy with R<sup>2</sup> of 0.71, RMSE of 0.52, and MAE of 0.44. The model was used to generate a spatial map showing the variability of the LAI of wheat fields.

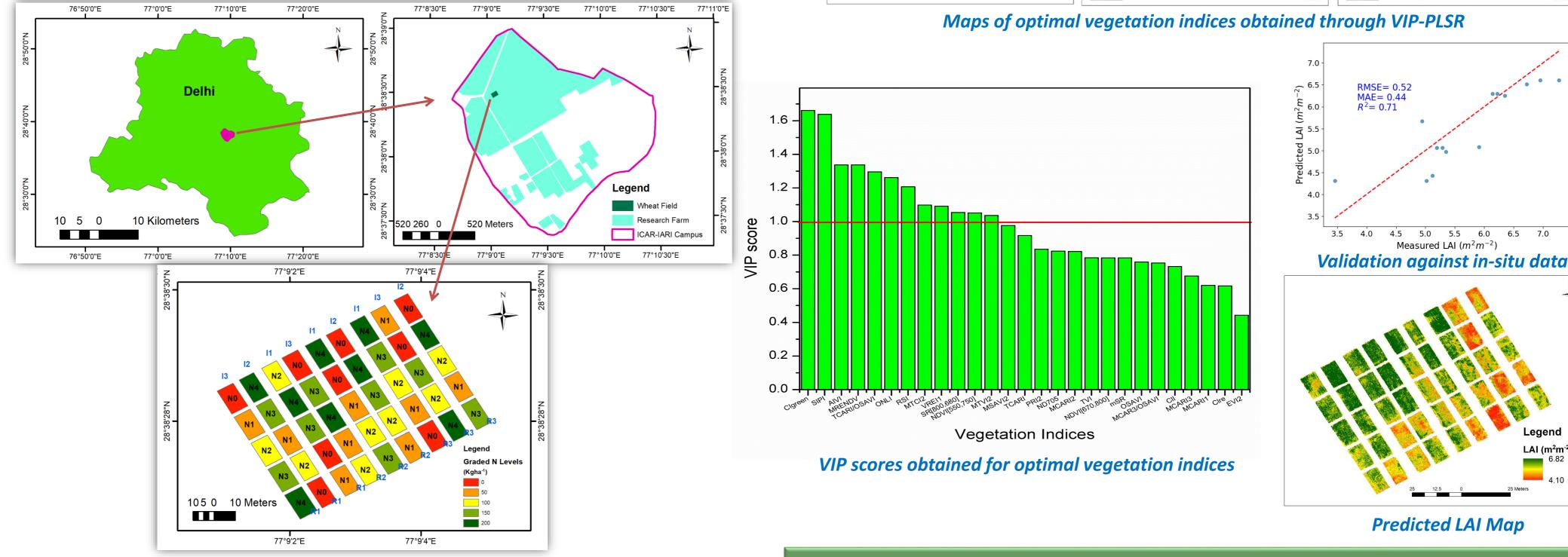


#### METHOD

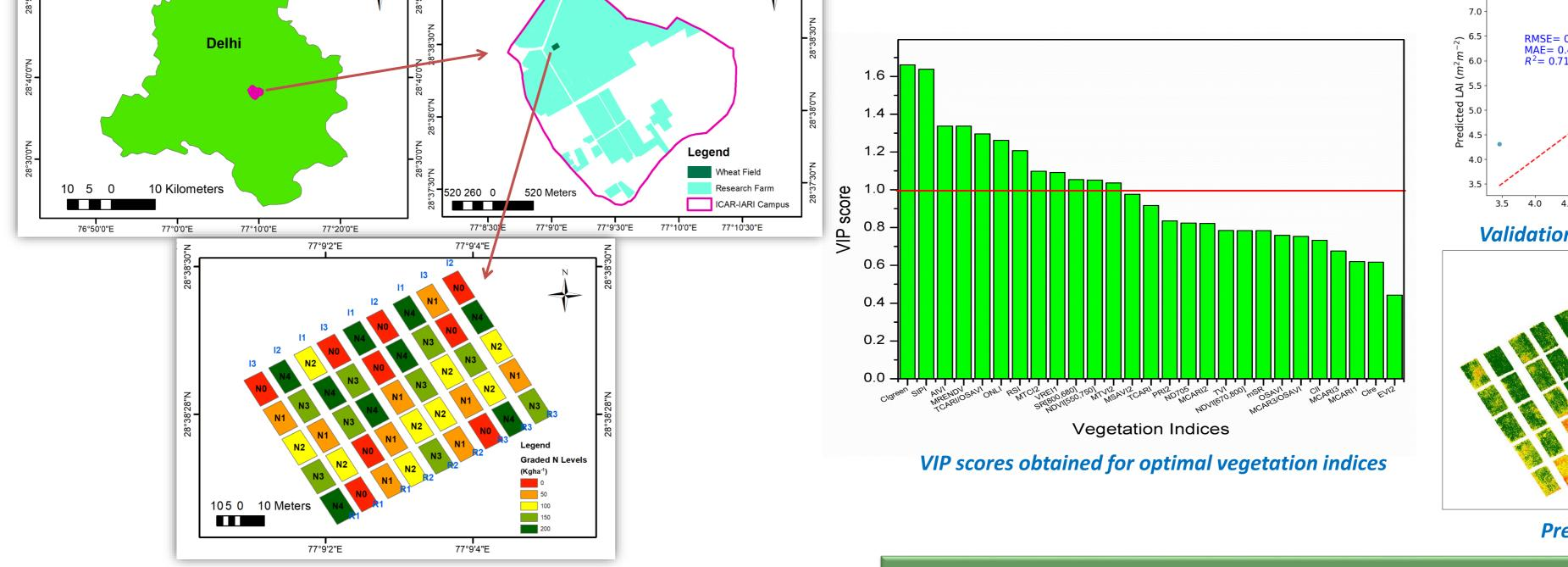
A total of twenty-seven hyperspectral vegetation indices were computed. The PLS (Partial Least Squares) regression combined with the VIP (Variable Importance in the Projection) scores were used for selecting the optimum indices as feature vectors to the Extreme Gradient Boosting (Xgboost) model for predicting LAI.

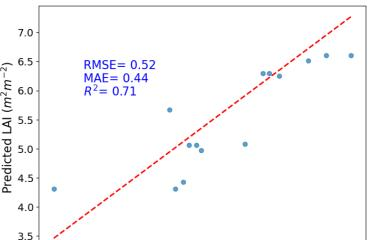


#### Workflow adopted for LAI mapping



Maps of optimal vegetation indices obtained through VIP-PLSR





Study area location and Wheat experimentation

#### ACKNOWLEDGEMENT



The results were achieved as a part of the research project "Network Program on Precision Agriculture (NePPA)" funded by the Indian Council of Agricultural Research (ICAR), India.

#### CONCLUSION

Accurate mapping of LAI for wheat crops was achieved by integrating highresolution UAV data and machine learning model. The results can be up-scaled to the farmers' s field for the operational delivery of LAI of crops to monitor crop growth and yielding prediction.

#### IECAG2024.sciforum.net