



Type of the Paper (Proceedings, Abstract, Extended Abstract, Editorial, etc.)

# A comparative analysis of analytical hierarchy process and machine learning techniques to determine the fractional importance of various moisture sources for Iran's precipitation<sup>+</sup>

Mojtaba Heydarizad <sup>1</sup>, Nathsuda Pumijumnong <sup>1,\*</sup> and Luis Gimeno <sup>2</sup>

- <sup>1</sup> Faculty of Environment and Resource Studies, Mahidol University, Nakhon Pathom, 73170, Thailand ; mojtaba.hey@mahidol.ac.th
- <sup>2</sup> Environmental Physics Laboratory (EphysLab), Facultad de Ciencias, Universidade de Vigo,

32004 Ourense, Spain; l.gimeno@uvigo.es

- \* Correspondence: nathsuda.pum@mahidol.ac.th; Tel. : +66-24415000-2311
- + Presented at The 5th International Electronic Conference on Atmospheric Sciences (ECAS 2022) on 16-31 July, 2022.
- **Abstract:** Iran is a semi-arid and arid region in southwest Asia. Hence, studying the moisture sources of precipitation in this country has great importance. Iran's moisture sources have been determined for dry (May-October) and wet (November to April) periods. Understanding the importance of each moisture source influencing Iran has great application in climatological models. In this study, the fractional importance of various water bodies providing moisture for Iran has been determined for 35 years (1981-2015) by various machine learning as well as Analytical Hierarchy Process (AHP) and Fuzzy AHP models. Finally, the accuracy of developed models was valdiated by Coefficient of determination (R<sup>2</sup>) and Mean Squared Error (MSE).

**Keywords:** Iran; Moisture sources; Fractional importance; Machine learning techniques; FLEXPART model

Academic Editor: Anthony Lupo

Published: 20 July 2022

**Publisher's Note:** MDPI stays neutral with regard to jurisdictional claims in published maps and institutional affiliations.



**Copyright:** © 2022 by the authors. Submitted for possible open access publication under the terms and conditions of the Creative Commons Attribution (CC BY) license (https://creativecommons.org/license s/by/4.0/). 1. Introduction

Iran is a semi-arid and arid country in the Middle East region with an annual precipitation average of 252 mm which has faced a water shortage crisis from early times. Hence, various elements of the hydrological cycle should be studied deeply and accurately in this country. The hydrological year in Iran is divided into dry (May to October) and wet (November to April) periods [1,2]. Iran's climate is under the influence of various air masses such as continental polar (cP) from the north, maritime polar (mP) from the northwest, Mediterranean (MedT) from the west, continental tropical (cT) from the southwest, all belong to wet and cold periods. However during hot and dry periods, only a maritime tropical (mT) air mass from the southeast direction influences Iran[1,2]. This is due to the high pressure Azores which expands over large parts of Iran and prevents air masses and moisture from entering the country [1,2]. These various air masses bring the moisture from the nearby water bodies. Numerous studies have been dedicated to the variations of precipitation across Iran including [1,3–6]. However, a few

number of studies including [1,7–9], focus on the moisture sources and their trajectories toward Iran. This is maybe due to a much more complicated process and software needed to monitor moisture sources.

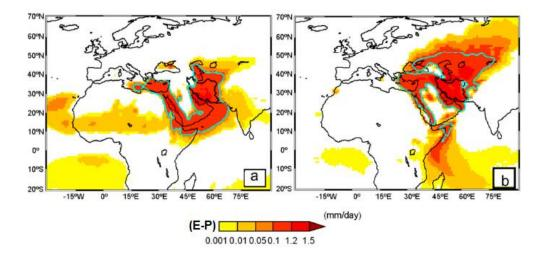
The moisture sources for Iran precipitation have been determined using the Lagrangian Particle Dispersion Model (FLEXPART) version 9.0 developed by Stohl and James [10,11]. This model has been applied to track the air particle residing over Iran for 10 days backward in time which is the average residence time of the vapor in atmosphere [12]. The FLEXPART divides the atmosphere in to 2 million particles with an equal mass and then moves these particles by time in three (one vertical and two horizontal) dimensional wind field [13,14]. In each particle trajectory, the specific humidity in particle can be estimated considering the content of evaporation (e) and precipitation (p) in the particle using the equation 1 [10,11].

$$(e-p) = m (dq/dt)$$
(1)

In this equation, considering the mass of each particle (m) constant may cause a small error. However, according to Stohl and James [11], particles mass changes are so slight through the removal or addition of water. Finally, resolving the above equation for all the particle residing over the area (A) will result in the calculation of the surface freshwater flux (being the difference of area evaporation (E) and area precipitation (P)) by equation 2.

$$(E-P) \sim \frac{\sum_{k=1}^{k} (e-p)}{A}$$
(2)

For each parcel backward trajectory, the (E-P)>0 values indicate a region where evaporation exceeds precipitation. However, the region with (E-P)<0 indicates higher precipitation compared to evaporation. Finally, the moisture uptake from each water body has been calculated by masking each nearby water body area from the (E-P)>0 maps (Figure 1) developed using the FLEXPART model.



3 of 8

**Figure 1.** Seasonal variation of (E-P) > 0 (mm/day) for wet (a) and dry periods (b) between 1981 till 2015 [9].

The results of FLEXPART model outputs also show that the Arabian Sea with a share of 28.3% of total moisture uptake (Figure-2) is the dominant source for Iran moisture during wet periods, followed by the Persian Gulf with a share of 21.5% and the Mediterranean Sea with a share of 17.3%. However, during dry periods, the Red Sea plays the dominant role with a contribution of 52.2% followed by the Caspian Sea with a contribution of 16.7% [9]. In the Karimi and Farajzadeh study [15], they believed that the Arabian Sea and the Mediterranean Sea with a share of 39% and 38% are the main moisture providers for Iran precipitation. There is an important difference between their study and Heydarizad et al. study [9]. Karami and Farajzadeh considered the moisture uptake sources in Iran for the rainy season, while Heydarizad et al. considered moisture uptake sources for both dry and hot as well as wet and cold periods. This is the reason why the results of Karami and Farajzadeh's study are so similar to wet periods results in Heydarizad et al. study.

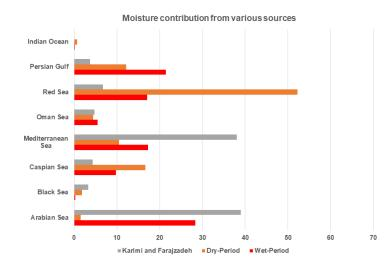


Figure 2. The contribution percentage of various moisture sources in Iran for wet and dry periods.

Although obtaining the contribution of each moisture source compared to total moisture uptake is extremely important, it is also needed to understand the fractional importance of each moisture source influencing precipitation amounts across Iran. To study the fractional importance of each moisture source influencing precipitation amounts arount various methods including Analytical Hierarchy Process (AHP), and machine learning techniques can be applied. The application of AHP methods to organize and analyze complicated scenarios has been conducted in numerous studies since Thomas L.Saaty has developed this method in the 1970s [16]. In addition to AHP, artificial intelligence and machine learning techniques can also be applied to investigate the fractional importance of each moisture source affecting precipitation in Iran. The application of machine

learning models in different aspects of the sciences has been increased dominantly during the last few years.

The aim of the following survey is to determine the fractional importance of various moisture sources influencing Iran during wet and dry periods using AHP and machine learning techniques.

#### 2. Materials and Methods

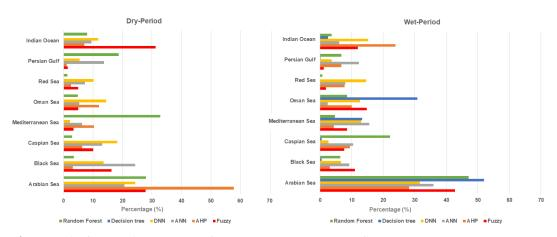
To determine the fractional importance of various moisture sources influencing Iran, the (E-P) values for each nearby water bodies has been calculated and used as input to the developed models. These (E-P) values have been used to simulate the precipitation amount across Iran using the AHP, and machine learning models including simple artificial neural network (ANN), deep neural network (DNN), Decision tree and Random forest. Finally, the accuracy of the adopted models was valdited by a comparison between real and simulated precipitation values on the testing subset using the coefficient of determination (R<sup>2</sup>), and Mean squared Error (MSE) using the equation 3.

$$MSE = \frac{1}{N} \sum_{i=1}^{N} (fi - yi)^2$$
(3)

Where N is the number of data points, fi the value simulated by the model and yi the actual value for data point i.

### 3. Results and Discussions

To study the fractional importance of various water bodies (including the Caspian Sea, The Mediterranean Sea, the Black Sea, The Arabian Sea, the Red Sea, the Oman Sea, the Persian Gulf, and the Indian Sea) which provide moisture for Iran, firstly (E-P) values for each water bodies for the period 1981 till 2015 by the FLEXPART model has been used from the pervious study [2,9]. The (E-P) values have been entered as input in various machine learning models to simulate the precipitation amount across Iran and the results are shown in Figure 3. It can be seen that during wet periods when in most parts of Iran precipitation occurs, the Arabian Sea has a dominant role influencing precipitation amounts in Iran according to all the developed models. However, during dry periods, dominant moisture sources vary in different developed models. For instance, the Arabian Sea has the dominant role influencing precipitation amounts according to the Random Ocean according to the Fuzzy model and the Mediterranean Sea according to the Random forest model.



**Figure 3.** The fractional importance of various moisture sources influences precipitation across Iran during wet and dry periods.

During wet periods, the Arabian Sea which is the dominant moisture provider (with a share of 28.3%) influenced precipitation amounts (with a fractional importance of 35.9%). However, the Red Sea and the Persian Gulf which have a high contribution to provide moisture (17.1% and 21.5%), have a weak role influencing precipitation amounts (with fractional importance of 8.0% and 12.3%). In contrast, the Black Sea and the Indian Ocean which have very weak contribution to provide moisture (with a share of 0.31 % and 0.23%) have stronger roles influencing the precipitation amount (with the fractional importance of 9.2% and 6.1%, respectively). These differences between the moisture contribution and the fractional importance of moisture sources influencing precipitation is due to local parameters which influence moisture in the atmosphere and provoke precipitation. For instance, the Red Sea and the Persian Gulf moisture normally can't be transferred deep inside the Iran plateau and they normally influence low elevation regions near the coastal area in the southern part of the Zagros mountains. In this region, climatology situation is not appropriate for precipitation to occur. However, the Black Sea moisture is transferred to Iran via a maritime polar (mP) air mass which influences the north-west part of Iran and normally causes intense precipitation in this region. On the other hand, the Red Sea which has a dominant role in providing moisture during dry periods (with a share of 52.2%) has very low influence on precipitation amount (with a fractional importance of 10.2%). As mentioned earlier, although the evaporation and moisture originate from the Red Sea and to a lower extent from the Persian Gulf is extremely significant due to high air temperatures during dry periods, their influence on Iran's precipitation amount is scarce. This is because of a significant role of atmospheric stability that exists in this region, which prevents moisture from turning into precipitation. In contrast to the Red Sea, the contribution of the moisture uptake from the Arabian Sea, the Black Sea, and the Indian Ocean is so scarce (with a share of 1.5%, 1.9%, and 0.7%, respectively), but their influence on precipitation amount across Iran is stronger (fractional importance of 24.3%, 13.6%, and 11.7%, respectively). Regarding the Black and Arabian Seas, the elevation in which these water bodies moisture is transferred to Iran and the local situation is appropriate for precipitation to take place. For the Indian Ocean, moisture originating from this water

body is transferred via maritime tropical (mT) air mass and causes intense monsoon precipitation in the southeast part of Iran.

Studying the performance of the developed models according to the  $R^2$  and MSE shows that none of the developed models are reliable and applicable during dry periods (Table-1). This is because the small amount of precipitation which occurs during dry periods in Iran is mainly under the influence of the local moisture sources and small scale climatology processes. During dry periods, although the amount of evaporation and (E-P) values are high, the parameters which are responsible for precipitation are not strong and active enough to cause precipitation to take place. The main reason which prevents precipitation from occuring during dry periods in large parts of Iran is atmospheric stability[9]. In stable atmospheric conditions, if an air parcel is lifted over a mountain or blown upward by an updraft, the lifted air parcel will sink down to the earth due to the fact that this air parcel is cooler than air particles around it. This phenomenon will prevent precipitation from taking place during dry periods in Iran [8]. In October (the beginning of cold and wet periods), the air temperature reduces which able the ascending motion of air parcels results in instability of the atmosphere and helps precipitation to take place. During wet periods, the ANN model had the best performance among the developed models, while the DNN model was the second best model. However, the Decision tree model performance was the worst among the studied models (Table-1).

	Wet periods			Dry periods				
Model	MSE		R <sup>2</sup>		MSE		R <sup>2</sup>	
	Training	Test	Training	Test	Training	Test	Training	Test
ANN	469	519	0.67	0.63	126	251	0.16	0.03
DNN	546	694	0.67	0.48	107	228	0.11	0.11
Decision tree	870	959	0.41	0.26	_	_	_	_
Random forest	517	889	0.43	0.28	244	412	0.12	0.01

Table 1. Performance of the developed models in the training and testing stage.

## 4. Conclusion

The results of this study show that the contribution percentage of moisture uptake from the various sources does not totally match the fractional importance of various moisture sources influencing the precipitation amount in Iran. This mainly occurs during dry and hot periods when the local phenomena dominantly control precipitation amount across this country.

**Author Contributions:** Conceptualization, M.H., L.G. and N.P.; methodology, N.P.; software, M.H.; validation, M.H. and L.G.; formal analysis, M.H.; investigation, M.H.; resources, L.G.; writing—original draft preparation, M.H.; supervision, N.P. and L.G.; project administration, N.P. All authors have read and agreed to the published version of the manuscript.

**Funding:** This research was funded by the faculty of Environment and Resource studies, Mahidol university, grant number MU-PD-2021-13 and Iran ministry of higher education.

Institutional Review Board Statement: Not applicable

Informed Consent Statement: Not applicable

Data Availability Statement: Data will be available on request.

**Acknowledgments:** Special thanks to our friends in Vigo university, Ourense campus in Spain. The first author also acknowledges the postdoctoral fellowship (no. MU-PD-2021-13) from the faculty of environment and resource studies, Mahidol university.

Conflicts of Interest: The authors declare no conflict of interest.

## References

- 1. Alijani, B. Iran climatology; fifth.; Payam nour publication: Tehran, 2000; ISBN 978-964-455-621-0.
- 2. Heydarizad, M. Meteoric water lines of Iran for various precipitation sources, Shiraz University, Iran, 2018.
- 3. Modarres, R.; Sarhadi, A. Rainfall trends analysis of Iran in the last half of the twentieth century. *J. Geophys. Res. Atmos.* **2009**, *114*, 101, doi:10.1029/2008JD010707.
- C. Balling, R.; Sadegh Keikhosravi Kiany, M.; Roy, S.; Khoshhal, J. Trends in Extreme Precipitation Indices in Iran: 1951–2007. *Adv. Meteorol.* 2016, 1–8, doi:http://dx.doi.org/10.1155/2016/2456809.
- 5. Rahimzadeh, F.; Asgari, A.; Fattahi, E. Variability of extreme temperature and precipitation in Iran during recent decades. *Int. J. Climatol.* **2009**, *29*, 329–343, doi:10.1002/joc.1739.
- 6. Tabari, H.; Talaee, P.H. Temporal variability of precipitation over Iran: 1966–2005. *J. Hydrol.* **2011**, *396*, 313–320, doi:https://doi.org/10.1016/j.jhydrol.2010.11.034.
- Pourasghar, F.; Tozuka, T.; Jahanbakhsh, S.; Sari Sarraf, B.; Ghaemi, H.; Yamagata, T. The interannual precipitation variability in the southern part of Iran as linked to large-scale climate modes. *Clim. Dyn.* 2012, 39, 2329–2341, doi:10.1007/s00382-012-1357-5.
- Heydarizad, M.; Raeisi, E.; Sori, R.; Gimeno, L.; Nieto, R.; Heydarizad, M.; Raeisi, E.; Sori, R.; Gimeno, L.; Nieto, R. The Role of Moisture Sources and Climatic Teleconnections in Northeastern and South-Central Iran's Hydro-Climatology. *Water* 2018, 10, 1550, doi:10.3390/w10111550.
- 9. Heydarizad, M.; Raeisi, E.; Sori, R.; Gimeno, L. The Identification of Iran's Moisture Sources Using a Lagrangian Particle Dispersion Model. *Atmosphere (Basel).* **2018**, *9*, 408.
- Stohl, A.; James, P. A Lagrangian Analysis of the Atmospheric Branch of the Global Water Cycle. Part II: Moisture Transports between Earth's Ocean Basins and River Catchments. J. Hydrometeorol. 2005, 6, 961–984, doi:10.1175/JHM470.1.
- Stohl, A.; James, P. Lagrangian Analysis of the Atmospheric Branch of the Global Water Cycle. Part I: Method Description, Validation, and Demonstration for the August 2002 Flooding in Central Europe. *J. Hydrometeor* 2004, 5, 656–678, doi:10.1175/1525-7541.
- 12. Numaguti, A. Origin and recycling processes of precipitating water over the Eurasian continent: Experiments using an atmospheric general circulation model. *J. Geophys. Res. Atmos.* **1999**, *104*, 1957–1972,

doi:10.1029/1998JD200026.

- Bagheri, R.; Bagheri, F.; Karami, G.H.; Jafari, H. Chemo-isotopes (<sup>18</sup>O & <sup>2</sup>H) signatures and HYSPLIT model application: Clues to the atmospheric moisture and air mass origins. *Atmos. Environ.* 2019, 215, 116892, doi:https://doi.org/10.1016/j.atmosenv.2019.116892.
- 14. Drumond, A.; Taboada, E.; Nieto, R.; Gimeno, L.; Vicente-Serrano, S.M.; Ignacio López-Moreno, J. Lagrangian analysis of the present-day sources of moisture for major ice-core sites. *Earth Syst. Dynam* **2016**, *7*, 549–558, doi:10.5194/esd-7-549-2016.
- Karimi, M.; Farajzadeh, M. Spatial and Temporal distribution of Iran's precipitation moisture. *J. Geogr. Sci. Stud.* 2011, 19, 109–127.
- 16. Saaty, R.W. The analytic hierarchy process—what it is and how it is used. *Math. Model.* **1987**, *9*, 161–176, doi:https://doi.org/10.1016/0270-0255(87)90473-8.