



1

2

3

4

5

6

7

Proceedings Inhabitants of the Heights: An Anthropological Perspective on the Selection of Sleeping Sites of *Brachyteles arachnoides* ⁺

Camila Mascaró Castro

FACSO, Facultad de Ciencias Sociales, Universidad de Chile, Santiago 7750000, Chile;

camila.mascaro@ug.uchile.cl or facsopre@uchile.cl; Tel.: +56229787869

+ Presented at the title, place, and date.

Abstract: The following research was conducted in Carlos Botelho State Park, São Paulo State, Bra-8 zil, about the overnight sites of the southern muriqui (Brachyteles arachnoides), an endemic primate 9 of the Atlantic Forest. A multiple factor statistical analysis was carried out to determine the selection 10 of the sleeping areas. Findings indicate that the southern muriqui choose their sleeping sites 11 based on comfort and hygiene factors, favoring body thermoregulation, deterring preda-12 tors and parasites, and staying in food supply locations. Brachyteles arachnoides is critically 13 endangered, therefore this work aims to contribute to the ethological and social recon-14 struction of the southern muriqui, approaching the understanding of their behavior pat-15 terns and their possible implications in human species evolution. It also intends to consol-16 idate an understanding from another non-human being, in order to generate a compre-17 hensive view of the ecosystem in new and old human generations that promote biodiver-18 sity conservation, based on a harmonious existence among the human primate and the 19 non-human animal. 20

Keywords: Brachyteles arachnoides; sleeping sites; Amerindian perspectivism

23

21 22

Citation: Castro, C.M. Inhabitants of the Heights: An Anthropological Perspective on the Selection of Sleeping Sites of *Brachyteles arachnoides. Proceedings* **2021**, *68*, x. https://doi.org/10.3390/xxxxx

Academic editor

Published: date

Publisher's Note: MDPI stays neutral with regard to jurisdictional claims in published maps and institutional affiliations.



Copyright: © 2021 by the authors. Submitted for possible open access publication under the terms and conditions of the Creative Commons Attribution (CC BY) license (http://creativecommons.org/licenses/by/4.0/). 1. Introduction

Brachyteles arachnoides (southern muriqui) plays a vital rol onside the Carlos Botelho 24 State Park, such as the dispersing of seeds as well as the maintenance of structure and 25 regeneration of large parts of the Atlantic Forests [1]. Therefore, the continuous reduction 26 of their habitat indisputably affects their sleeping sites, sites that don't just function to 27 recover in a physiological way, rather as seen in different primates, could be conductive 28 spaces for social relationships that take place during the night [2]. The study and identifi-29 cation of these places is relevant to understand the ethology of primates, to protect this 30 species, as well as to generate educational programs, improve the conservation of the 31 southern muriqui's developmental spaces and promote sustainable development in the 32 area. 33

Understanding that the southern muriqui is found in an important area of conservation and contributes to the preservation of the Atlantic Forest, why they seek out specific 35 places as sleeping sites must be investigated, the factors that affect such selection and to 36 comprehend the evolutionary implications of said options on the lineage of primates. 37 Equally, it is fundamental to comprehend how said selection could affect social aspects of 38 deprivation of liberty, bettering their quality of life. 39

It should be noted that the present study focuses on the search of utilizing new concepts to understand the otherness in a different manner outside of our own prepositions. 41 The so called "ontological turn" in anthropology has come to cement the idea that the difference between human and non-human beings is not the soul, but rather the body, 43 hence the shape of bodies must be more than a mere physical conformity. 44

Instead, being the conjunction of biological instruments that permits a species to oc-1 cupy a determined habitat and develop there a mode of existence by which it can better 2 identify itself [3–6]. These different corporeal beings bring with them a diversity of per-3 ceptions and points of view, as well exemplified by Viveiros de Castro [4] in stating, if 4 animals perceive humans as predators, it is because their point of view depends on their 5 bodies, which distinguish themselves from our bodies based on the intrinsic dispositions 6 which characterize them. 7

One way to access this is through the observation techniques of social sciences, such as ethnography and ethology, due to its faculties made for studying and elucidating that which is a questioned part of primatology. Thus, is to know a new other, one other that is not generated purely by its pairs, but also in its relation to human primates creates a new alterity, another non-human [7].

2. Materials

2.1. Individuals and Place of Study

The park study zones are divided in two, HQ 1 and HQ 2. HQ 1 was utilized for the development of this body of work, location that corresponds to the work site for the "Pro-Muriqui Asociation", founded in the year 2000 [1], hunting-free zone.

This space accounts for a group of approximately 50 southern muriquis (Brachyteles arachnoides), which are divided in group of fission-fusion, which is normally used to study smaller groups. These primates are habituated to being observed, since their monitorization since the year 1986 [8].

2.2. Selection of Sites

The study was realized between the months of September and October 2018. The first month consisted of an observation through pedestrian walking trails and non-established paths for 12 h daily (6:00 a.m. to 18:00 p.m.), following the trajectories of the southern Muriqui with the aid of a local guide from the Pro-Muriqui Association.

During this stage of the investigation, sleeping sites were identified taking into consideration the observations made by the officials at the Pro-Muriqui Association for approximately 20 years. Throughout the rounds of the park in each of the 10 sleeping sites, locations and geographical coordinates for a reference tree which was used with more frequency than the others was noted.

During the second month of work, the data collection was deepened pertaining to 32 different ecological variables of interest for the study. These correspond to the pres-33 ence/absence of liana inside the sleeping sites, presence/absence of slopes, cardinal orientation of the sleeping sites, species of trees present on the site, physiological characteristics 35 of the trees utilized (height of the first branch, maximum height of the tree, leafiness of 36 the crown, height of the branch chosen to spend the night). 37

3. Data Collection

3.1. Sleeping Sites

The dimensions used to delimit the sleeping sites were established in relation to the largest area used to spend the night, which consists of dimensions approximately 100 × 41 100 m. In each site, the sleeping trees consist of a distance of 50 m from each other. Geo-42 graphical barriers were considered for inter-site differentiation. The geographical coordi-43 nates of the grid were taken through a GPS Garmin GpsMap 64 sx, to then proceed to the 44 physical description of the site, considering the geographical orientation of the slope (if 45 one is found there) with use of a compass. 46

3.2. Variables of the Sleeping Trees

A GPS Garmin GpsMap 64 sx was utilized to mark the coordinates of each sleeping 48tree within the sites. The common and scientific name of each tree was then noted in order 49

13

8

9

10

11

12

14 15 16

17

18

19

20 21

22 23

24

25

26

27

28 29 30

31

39 40

47

1

2

3

4

7

8

9

13

to observe any preference for a specific species in contrast to the environmental offering of species present on the site.

Finally, the following variables of each sleeping tree per site were registered, following the parameters utilized by Liu and Zhao [9]:

- Height of the tree: A Nikon Laser Forestry Pro altimeter was used to measure the 5 1. height from floor to crown. 6
- 2. Height of the first branch: The height of the first branch was measured using a Nikon Laser Forestry Pro altimeter.
- 3. Density of crown: 1: very leafy; 2: can be seen through them; 3: very few leaves.
- 4 The location of the branch chosen by the muriquis was measured in relation to the 10 crown: Close to the crown (≤ 3 m), half off the crown (>3 m y < 6 m), and far from the 11 crown (≥6 m). 12

3.3. Presence of Predators

The presence of escape routes and proximity between trees was observed, the pres-14 ence of marks left by possible predators was also taken into account, such as jaguars (Pan-15 thera onca, Puma concolor) and Birds of prey (Spizaetus tyrannus), inside the Carlos Botelho 16 State park [10]. 17

3.4. Climate Conditions

The daily temperature was recorded in Celsius with a thermometer found in the for-19 est. Likewise, the levels of precipitation were registered with the use of a pluviometer as 20 well as the period of use of the site (dry days-rainy days). 21

3.5. Proximity to Food

For this point, 20 trees within each quadrant which were taken advantage of by the southern muriqui after their feedings were sough. Later each tree species was identified using routed ribbons placed there by the workers of the Pro-Muriqui Association as basis of a large trajectory of observation and previous knowledge of each species.

In a first instance of analysis, tables of frequencies were created in order to organize, summarize and distribute the data according to each frequency, in addition to obtaining the variables of mode and mean.

In the case of the variables of precipitation (P) and temperature (T°) of the sites that make up the samples, a variance analysis or ANOVA analysis was made.

4. Results

A topographical height range in which the sleeping sites are located is established, 33 one which fluctuates between 721,707 m.s.n.m. and 743,79 m.s.n.m. Meanwhile, the pres-34 ence of slopes is notable within all sites, with a preference for those oriented towards the 35 southeast and, in addition, the proximity of the study sites to rivers is relevant at 90% of 36 the studied sites. On the other hand, it is noted that out of all 10 sites, only one has lianas. 37

In 70% of the sites there is a distance of less than ten meters between trees and, of the remaining 30%, all have close connections to each other through proximity of their 39 branches. It is also worth noting the presence of ferns at ground level, in 8 out of 10 sites. 40

As far as the utilization of the site's sleeping trees, there is an observable fluctuation 41 between 1 and 6 trees per site, an average frequency of 2 trees per sleeping site. 42

4.1. Tree Species

A registry of 226 trees within the 10 observed sites which correspond to trees meant 44 for sleep and for feeding, of these, only 40 were recognized along with their genus. At the 45 same time, the diversity of trees used for sleeping is less than the ones used for feeding, 46 Yellow Cinanamon being the most used and for feeding Brown Cinnamon. 47

18

22

23

24

25

26

27

28

29

30 31 32

38

Respect to the measurements registered on the height of sleeping trees (n = 26), we 2 can observe that the height of trees used by the muriquis varies between 19.05 and 22.18 3 m. The measurements registered on the height of the first branch of the trees used for sleep 4 have a median of 12.34 m, with a standard deviation of 2.05 m. A preference on the height 5 of the first branch is noted to be between 10.80 and 13.57 m. 6

An observable preference on part of the muriquis is for crowns that are middely dense, in short, that you can see through, in correspondence with 61.5% of selected trees (Table 1). Plus, a 38.5% registry of trees with low density crowns.

Table 1. Density of the sleeping tree's crowns.

Density of the Crown	Frequency of Trees (<i>n</i> = 26)
Very dense	0
You can See through	16
Low density	10

Regarding the location of the sleeping branch, we can observe that of the 26 trees 11 registered, the total of the observed individuals presents a selection preference for a loca-12 tion of the sleeping branch less than 3 m, from the treetop (height maximum) (Table 2). 13

Table 2. Location of sleeping branch in sleeping trees.

Sleeping Branch Location	Frequency of Trees (<i>n</i> = 26)	
Less than 3 m from the maximum height of the tree ($x < 3$ m).	26	
More than 3 m and less than 6 m from the maximum height of the tree	0	
(3 m > x < 6 m).	0	
More than 6 m from the maximum height of the tree ($x > 6$ m).	0	

4.3. Climate Conditions

Regarding the variables of temperature and rainfall, an ANOVA test was carried out 16 to identify if whether climatic factors have an impact on the selection of sleeping sites. For 17 rainfall, a p value of 0.322 was observed and for temperature a p value of 0.138, indicating that there are no significant differences between the sites because the value is greater than 0.05 (Table 4). These values would indicate a low or no significance in the selection of 20 sleeping sites. 21

5. Discussion

5.1. Choice of Sleeping Places Based on Comfort and Higiene

The advantages presented around the adaptive processes indicate that Brachyteles 24 arachnoides selects its sleeping sites mainly based on the comfort and hygiene. This focuses 25 on the factors that generate the well-being and physiological satisfaction of the individual, 26 in this case the *B. arachnoides* [2]. This selection would be made based on the choice of 27 specific trees (Figure 1) located in a topography represented by slopes of evergreen forest 28 with a preference of cardinal southeast orientation, with nearby trees for food and various 29 plant strata both for displacement and for spending the night. 30

10

7

8

9

1

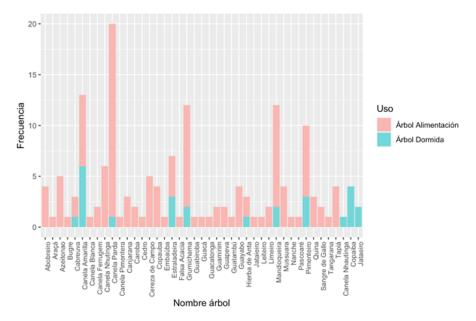
4 of 8

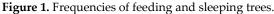
14



22

23





This selection shows us that the southern muriqui follows certain "patterns" that 3 would imply the delivery of adaptive advantages, contributing to the opening of social 4 development, the displacement of primates and increasing ecological efficiency in the face 5 of present resources [2,11]. However, not all the factors are direct incidents of the selection 6 of the sleeping site, since the temperature (Table 3) is not important for the selection in 7 these primates, probably due to the little variability of temperature and annual rainfall of 8 the Atlantic Forest [12].

Table 3. ANOVA Analysis of Temperature and Precipitation.

Pruebas de efectos inter-sujetos

Variable dependiente: Sitio Tipo III de Media suma de cuadrados gl cuadrática F Sig. Origen Modelo corregido 232,816ª 30 7,761 1,725 ,233 Intersección 309,047 1 309,047 68,677 <,001 Temperatura°C 143,565 14 10,255 2,279 ,138 Precipitacionesmm 13 1,446 84,564 6.505 .322 Temperatura*C * 3,769 1 3,769 ,838 ,391 Precipitacionesmm Error 31,500 7 4,500 Total 1136,000 38 Total corregido 264,316 37

a. R al cuadrado = ,881 (R al cuadrado ajustada = ,370)

5.2. Social Aspects of Choosing Sleeping Places

Within the life histories of these primates, the repetition of these selection patterns13leads to the generation of attachment to the physical spaces where they develop [13]. This14can not only be seen in territorial defense behaviors, or in compliance with the hypothesis15of comfort, understanding that there is necessary this calm to be able to live, but it can16also be observed in the modification of the spaces, such as, for example, the dispersal of17primates in the trees to generate beds with greater comfort.18

10

1

2

Along with the concept of territory, it is also possible to visualize a configuration on 1 a smaller scale that remains constant in the selection of sleeping and foraging spaces of 2 the southern muriquis. This is made up of the selected characteristics of each site (see 3 Tables 1–3, Figures 1 and 2), in which the animals find rest and safety in the community, 4 so it will be called with the concept of "home". This physical space called home highlights 5 the ability of primates to socialize, since it provides well-being in the face of environmen-6 tal pressures as well as responds to a certain collective memory in the selection and recur-7 rent use of spaces both to spend the night and to develop their daily activities [14,15]. 8

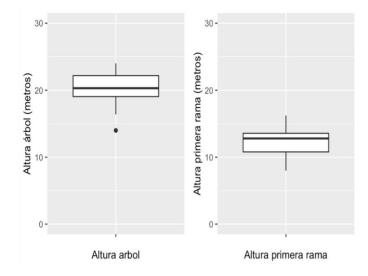


Figure 2. Height of sleeping trees and height of first branch of sleeping tree.

This allows us to reflect on the way in which the muriqui creates its own identity in 11 the logic of inclusion/exclusion of the other to generate community ties that will last over 12 time. This exercise of creating otherness highlights how the concept of identity group or 13 home is indivisible to the concept of territory, since both are jointly constructed in logics 14 of inclusion, exclusion and memory to allow the harmonious development of the muriqui 15 groups along the Atlantic Forest [16]. 16

The concepts presented above become extremely relevant in the current context, where capitalist depredation of the environment has generated the irreparable destruction of a large part of the ecological niches used by neotropical primates [17]. One way to reduce the negative effects of animal captivity is by rescuing the ethological needs of wildlife that contribute to long-term well-being.

However, this is interrupted by the hierarchical opposition between human and nonhuman animals [18,19], making the latter's own perspectives and interactions invisible, such as specific cultural and social qualities of each species, as well as the potentiality of agency and change on the material reality they inhabit. 25

These biases are observed, specifically, in spaces of animal captivity in which, when 26 entering or being born in these spaces, the primate is limited to understanding what is 27 presented by humans as a social and territorial space suitable for other species [19]. The 28 main problem of the above is the eradication of the evolutionary memory present in each 29 species, causing a conditioning that limits the optimal development of the life of the individuals and future generations present in these contexts. 31

6. Conclusions

We can establish that there is a preference for sites that present similar characteristics, 33 which correspond to: height of the first branch, height of the tree, density of the treetops, 34 presence of river, distance between trees and tree species. 35

32

9

- 1. Regarding the tree species that appeared in the sleeping sites, it was possible to identify a diversity of 43 species, which were used both for spending the night and for their food.
- The trees used for sleeping presented a standard height of 20 m, the height of the first 4 branch of the tree presented an average of 12.34 m. In turn, the selected trees mostly 5 had a top in which you could see through it. As for the "sleeping bed", it was presented with a height of no less than 3 m from the top of the tree.
- 3. The sleeping sites were located at heights between 700 and 800 m above sea level.
 8. Most of them were ferns on the ground and constantly moving water courses. All the
 9 sites were located on slopes and had the immediate presence of feeding trees. Of the
 10 total of the sites, 3 were reused for a maximum of two days and no presence of other
 11 primates were observed within the same sleeping site.
 12

Among the reflections that derive from this work, it is important to highlight that this 13 knowledge from the behavioral ecology of *Brachyteles arachnoides* leads us to generate a 14 comprehensive notion about his life model. At the same time, it allows data to be delivered 15 to achieve a comprehensive conservation of the biotic and abiotic components that are 16 part of the physical spaces selected to spend the night in the southern muriqui within the 17 Atlantic Forest. Understanding that the ecosystem is highly fragmented and threatened 18 due to the presence of agriculture and logging, among other factors, which makes the 19 evolutionary development and conservation of individuals immensely difficult. 20

A contribution to this one can be made from the academic field, since it is through 21 research that we can increase the knowledge we have of what is foreign to us, allowing us 22 to expand horizons towards the creation of new urban realities free from a capitalist and 23 extractivist perspective. This perspective, which we once lacked [3], allowed relationships 24 between organisms from a harmonious space where both realities converge for a horizon-25 tal coexistence. 26

That is why it is essential to capture this understanding from a non-human other in 27 the educational field, in order to generate an integral vision of the ecosystem in new and 28 old human generations that promote the conservation of biodiversity and a harmonious 29 existence with the world around them. 30

Acknowledgments: The realization of this study was thanks to the willingness of the Muriqui Association to receive me in its research center and to the Great Ape Project for financially supporting31sociation to receive me in its research center and to the Great Ape Project for financially supporting32part of the project. I am very grateful to Miriam Perez De los Rios, René Bobe, Mauricio Talebi, and33Catalina Garnham Brunel for their research recommendations, and Gabriel Castro Hebel and Louise34Regina Aguiar for your help with my English.35

Conflicts of Interest: I declare that there is no conflict of interest. The founding sponsors had no36role in the design of the study; in the collection, analyzes, or interpretation of data; in the writing of37the manuscript, and in the decision to publish the results.38

References

- Talebi, M.; Soares, P. Conservation research on the southern muriqui (*Brachyteles arachnoides*) in São Paulo State, Brasil. *Neo.* 40 *Primates* 2005, 13, 53–59, doi:10.1896/ci.cabs.2005.np.13.1. Available online: https://www.researchgate.net/publication/230898042_Conservation_research_on_the_southern_muriqui_Brachyteles_arachnoides_in_Sao_Paulo_State_Brazil (accessed on 24 May 2020).
- Anderson, J.R. Ethology and ecology of sleep in monkeys and apes. Adv. Study Behav. 1984, 14, 165–229, doi:10.1016/S0065-44 3454(08)60302-2. Available online: https://www.sciencedirect.com/science/article/pii/S0065345408603022 (accessed on 19 March 45 2020).
- Viveiros de Castro, E. Perspectivismo y Multinaturalismo en la América Indígena. In *Racionalidad y Discurso Mítico*, 1st ed.; De
 Olivos, M., Ed.; Imprenta nacional de Colombia: Centro Editorial Universidad del Rosario: Bogotá, Colombia, 2003; pp. 191–
 224.
- Viveiros de Castro, E. Introducción al perspectivismo amerindio. In *La Mirada del Jaguar*, 1st ed.; Tennina, L., Bracony, A., Sburlatti, S., Eds.; Tinta Limón ediciones: Buenos Aires, Argentina, 2013; pp. 1–288.
- 5. Ingold, T. *The Perception of the Environment: Essays on livelihood, Dwelling and Skill,* 1st ed.; Taylor & Francis Group, Routledge: London, UK, 2000; pp. 1–480.

1

2

3

39

52

- 6. Descola, P. Más Allá de Naturaleza y Cultura, 1st ed.; Pons, H., Ed.; Amorrortu: Buenos Aires, Argentina, 2012; pp. 1–619.
- Rapchan, E.S.; Neves, W.A. Primatologia, culturas não humanas e novas alteridades. *Sci. Studia* 2014, *12*, 309–329, doi:10.1590/S1678-31662014000200005. Available online: https://www.revistas.usp.br/ss/article/view/98118 (acessed on 12 May 2020).
- 8. Bueno, M. Estimativa Populacional de Muriquis-do-sul (*Brachyteles arachnoides, PRIMATES, É. Geoffroy 1806*) e Avaliação da caca no Parque Estadual Carlos Botelho, Continuum Ecológico de Paranapiacaba, São Paulo. Master's Thesis, Universidad Federal de São Paulo, São Paulo, Brasil, 2014.
- 9. Liu, Z.H.; Zhao, Q.K. Sleeping sites of *Rhinopithecus bieti* at Mt. Fuhe, Yunnan. *Primates* **2004**, 45, 241–248, doi:10.1007/s10329-004-0091-y. Available online: https://pubmed.ncbi.nlm.nih.gov/15278833/ (accessed on 12 May 2020).
- De Moraes, P.; De Carvalho., O.; Strier, K. Population variation in patch and party size in muriquis (*Brachyteles arachnoides*). *Int. J. Primatol.* 1998, *19*, 325–337. Available online: https://link.springer.com/article/10.1023/A:1020339817762 (accessed on 12 May 2020).
- 11. Kosheleff, V.P.; Anderson, C.N. Temperature's influence on the activity budget, terrestriality, and sun exposure of chimpanzees in the Budongo Forest, Uganda. *Am. J. Phys. Anthropol.* **2009**, *139*, 172–181, doi:10.1002/ajpa.20970. Available online: https://onlinelibrary.wiley.com/doi/abs/10.1002/ajpa.20970 (accessed on 12 May 2020).
- 12. Morellato, L.P.C.; Haddad, C.F. Introduction: The Brazilian Atlantic Forest 1. *Biotropica* 2000, *32*, 786–792, doi:10.1111/j.1744-7429.2000.tb00618.x. Available online: https://onlinelibrary.wiley.com/doi/abs/10.1111/j.1744-7429.2000.tb00618.x (accessed on 01/04/2020).
- 13. Tinbergen, N. The functions of territory. *Bird Study* **1957**, *4*, 14–27, doi:10.1080/00063655709475864. Available online: https://www.tandfonline.com/loi/tbis20 (accessed on 12 May 2020).
- 14. Dutra, M. Escolha de árvore e sítio de dormir e sua influencia na rota diária de um grupo de *Cebus nigritus*, no Parque Estadual Carlos Botelho, SP. Tesis de maestría en Psicología, Universidad de São Paulo, São Paulo, Brasil, 2009.
- 15. Sarges, K.L. Cognição Espacial de muriquis-do-norte (*Brachyteles hypoxanthus*—Primates, Atelidae). Master's Thesis, Universidad Federal Do Espírito Santo, Espírito Santo, Brasil, 2014.
- 16. Anzaldúa, G. Borderlands/La Frontera: The New Mestiza, 1st ed.; Capitán Swing: Andalucía, España, 1987; pp 1–305.
- 17. Ceballos, G.; Ortega-Baes, P. La sexta extinción: La pérdida de especies y poblaciones en el Neotrópico. *Conservación Biológica: Perspectivas de Latinoamérica*, 1st ed.; Simonetti, J.Y., Dirzo, R., Eds.; Editorial Universitaria: Santiago, Chile, 2011; pp. 95–108.
- Haraway, D.; Ishikawa, N.; Gilbert, S.F.; Olwig, K.; Tsing, A.L.; Bubandt, N. Anthropologists are talking–about the Anthropocene. *Ethnos* 2016, *81*, 535–564, doi:10.1080/00141844.2015.1105838. Available online: https://www.tandfonline.com/doi/full/10.1080/00141844.2015.1105838 (accessed on 04/03/2020).
- Mañalich, J.P. Animalidad y subjetividad. Los animales (no humanos) como sujetos-de-derecho. *Rev.De Derecho (Valdivia)* 2018, 31, 321–337, doi:10.4067/S0718-09502018000200321. Available online: http://revistas.uach.cl/index.php/revider/article/view/3835 (accessed on 4 March 2020).

1

2

3

4

5

6

7

8

9

10

11

12

13

14

15

16

17

18

19

20

21

22

23

24

25

26

27

28

29