# A regional sensitivity analysis of a multi-variable hydrological model: A case study of a Greek catchment

Venetsanou P., PhD Researcher, Aristotle University of Thessaloniki
Anagnostopoulou Ch., Associate Professor, Aristotle University of Thessaloniki
Loukas A., Associate Professor, Aristotle University of Thessaloniki
Voudouris K., Associate Professor, Aristotle University of Thessaloniki

**3rd International Electronic Conference on Water** Sciences (ECWS-3)

#### Scope

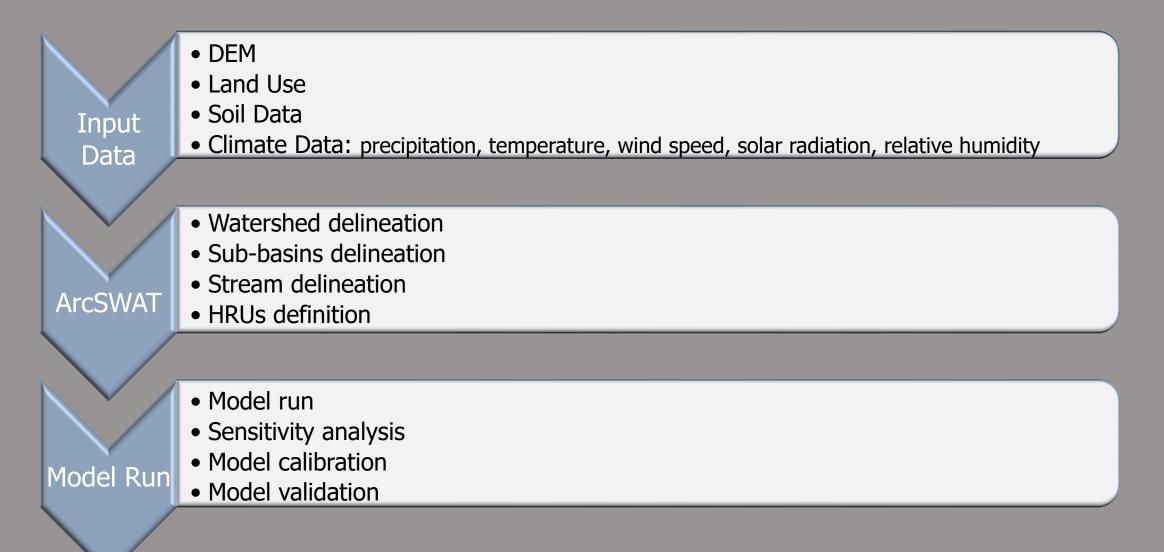
SWAT application for the watershed modelling	
	Sensitivity analysis of the hydrological budget components
Establish the water budget of a watershed	
	Investigate which of the climate parameters mostly influence on model's performance

# **Hydrological Modelling**

- Type of model: semi-distributed and physically based model
- SWAT
- Capability: running on a daily time step

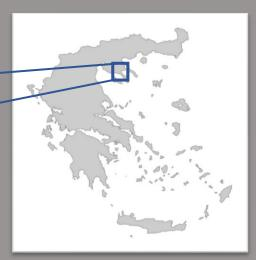
• Utility: assessment the impact of the land and agricultural management practices on water, sediment and agricultural chemical yields

## **SWAT Structure**



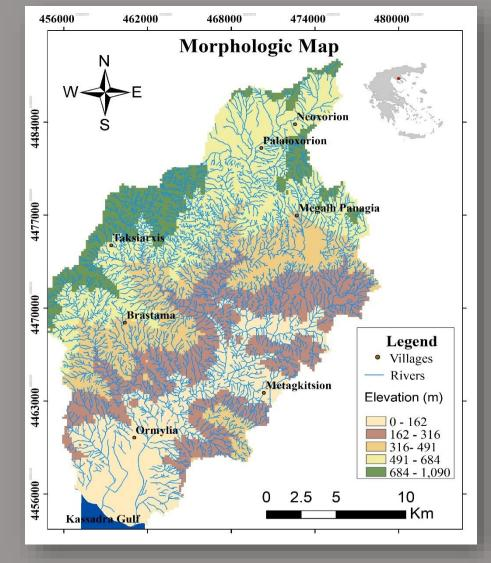
#### General Characteristics





#### General Characteristics

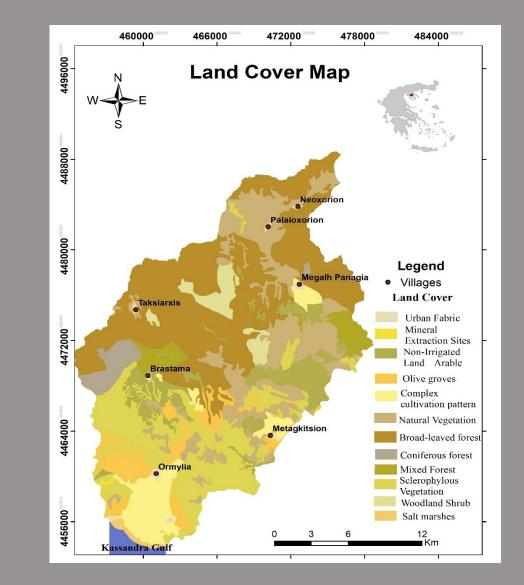
- The Havrias river basin is one of the most significant watershed of Halkidiki in north Greece.
- Its elevation varies between 0 m and 1090 m, covering an extent of 472 km<sup>2</sup>, based on the GIS Analysis.
- The mean slope of the watershed is about 22%.
- The Mediterranean climate (CSa) is identified in the research area.



National Cadastre and Mapping Agency S.A. of Greece

#### Land Cover

- The agricultural land represents approximately 33% of the total area.
- The major crops are the olive groves.
- Broad-leaved, coniferous and mixed forests occupy the northern part of the watershed.

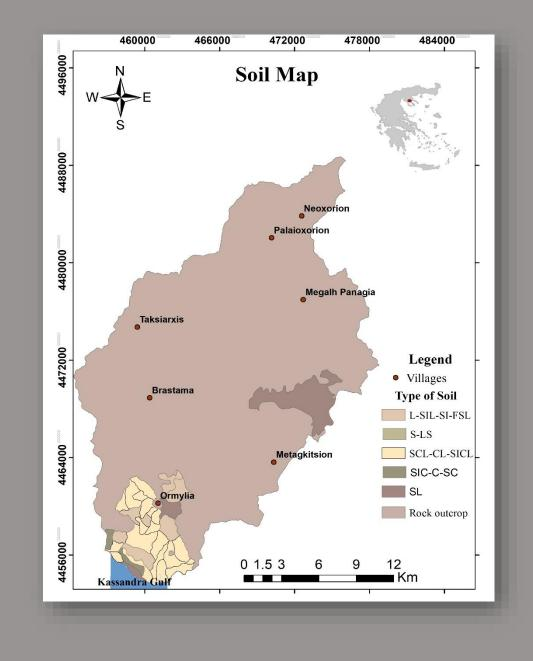


https://land.copernicus.eu/pan-european/corine-land-cover/clc-2012

#### Geology

 The coastal part is consisted of alluvial deposits, lacustrine and lagoon sediments, red clay and basic conglomerates series.

 Metasedimentary rocks, gneiss, phyllite, recrystallized limestone, gabbro, pyroxenites and dounites are encountered in the rest of the basin.

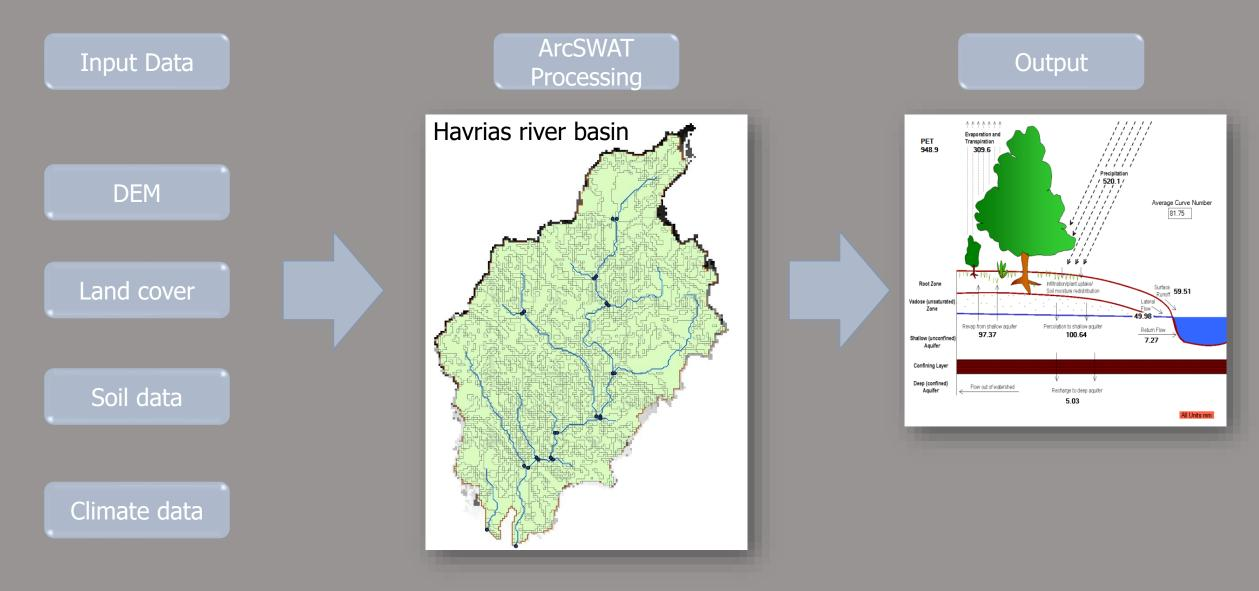


#### Climate Data

- The ERA-Interim daily reanalysis climate data with a spatial resolution of 12.5 km were used:
  - I. precipitation
  - II. maximum and minimum temperature III.wind speed
  - IV. solar radiation
  - V. dew point temperature
- Time period: 1981-2000



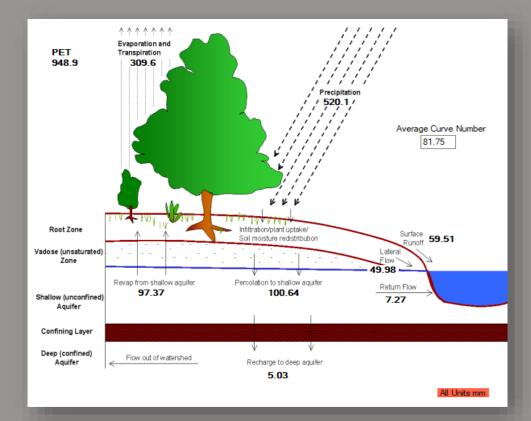
# **SWAT Application**



## **SWAT Results**

Based on the SWAT simulation results regarding to the period from **1981 to 2000**:

- the evapotranspiration was calculated equal to 309.6 mm, representing about the 60% of the mean annual precipitation (520.1 mm) of the Havrias river basin.
- the potential evapotranspiration was estimated equal to 949 mm.
- the percolation to shallow aquifer was estimated equal to 106.64 mm and the recharge to the deep aquifer equal to 5 mm.
- the surface runoff was computed at 59.51 mm.



The hydrological procedures of the Havrias river basin for the period 1981-2000

# **Sensitivity Analysis**

The sensitivity of the hydrological parameters to the alteration of the climate data was analyzed by using eleven hypothetical scenarios:

Scenario	Temperature	Precipitation	Wind speed	Relative Humidity
	(°C)	(%)	(%)	(%)
1	+1	0	0	0
2	+2.5	0	0	0
3	0	-5	0	0
4	0	-10	0	0
5	+2.5	0	+50	0
6	+2.5	-5	+50	0
7	+2.5	-5	+50	-25
8	+2.5	+5	+50	+10
9	0	+5	0	0
10	0	+5	0	+5
11	0	0	+50	0

# **Sensitivity Analysis**

The following results can be drawn from the Swat simulation of the Havrias river basin under the hypothetical climate scenarios:

Scenario	Potential Evapotranspiration (mm)	Evapotranspiration (mm)	Percolation (mm)	Surface Runoff (mm)
1981-2000	949	309.6	106.6	59.5
1	979	311.3	98.6	60.2
2	1024.5	314.0	96.2	60.3
3	949.0	299.1	93.9	53.2
4	949.0	289.4	86.3	47.7
5	1219.3	332.1	84.4	56.5
6	1219.3	321.9	77.6	50.3
7	1515.6	359.4	52.9	41.9
8	1143.9	350.2	54.6	61.5
9	949.0	316.9	108.7	66.9
10	900.8	321.1	106.0	66.0
11	949	308.2	101.2	59.8

# **Sensitivity Analysis**

The following results can be drawn from the Swat simulation of the Havrias river basin under the hypothetical climate scenarios:

- The temperature increase by 2.5 °C (Scenario 2) resulted in increase by 8% and 1.4% in potential evapotranspiration and in evapotranspiration, respectively. On the contrary, the percolation to the shallow aquifer and the recharge to the deep aquifer was decreased by 9.3%.
- Reducing and increasing the precipitation, reduced and increased all the hydrological components, respectively. No changes observed in the potential evapotranspiration.
- Increasing only the wind speed (Scenario 11) resulted in slight decrease in evapotranspiration, percolation and consequently in recharge.
- The largest increases of evapotranspiration and decreases of runoff and percolation obtained when all the climate parameters (temperature, precipitation, wind speed, relative humidity) were changed.
- Scenario 7 showed an augment by **59%** and **13%** in potential evapotranspiration and evapotranspiration, respectively, whereas a decrease by 50% and 11% in percolation and hence in recharge to deep aquifer and in surface runoff, accordingly

#### Conclusions

• The sensitivity analysis showed that the Havrias river basin is vulnerable to the variability of the climate parameters.

 Based on the SWAT simulation results, the temperature, the precipitation and the relative humidity highly influence the hydrological budget components of the study area.

• The wind speed has negligible role in hydrological processes

#### Conclusions

 This paper is a preliminary research on the assessment of the sensitivity of the hydrological components to potential future climate change, laying the foundation for using the climate models outputs so as to quantify the climate change impacts on water resources.

• The couple of reliable climate and hydrological models is essential in order water managers to be able to build scenarios providing sustainability against the anticipated climate change.

#### References

- IPCC Climate Change 2013. Synthesis Report. 2013.
- Ficklin, D.L., Luo, Y., Luedeling, E.,; Zhang, M. Climate change sensitivity assessment of a highly agricultural watershed using SWAT. Journal of Hydrology 2009, 374, 16-29, DOI: 10.1016/j.hydrol.2009.05.016.
- Fadil, A., Rhinane, H., Kaoukaya, Y.K.,; Bachir O.A. Hydrologic Modeling of the Bouregreg Watershed (Morocco) Using GIS and SWAT Model. Journal of Geographic Information System, 2011, 3, 279-289, DOI:10.4236/jgis.2011.34024, http://www.SciRP.org/journal/jgis, (October 2011).
- Gneneyougo, E.S, Affoué, B.Y., Yao, M.K.,; Tié, A.G.B., Climate Change and Its Impacts on Water Resources in the Bandama Basin, Côte D'ivoire. Hydrology, 2017, 4, 18, 1-13, DOI:10.3390/hydrology4010018.
- Song, X., Zhang, J., Zhan, C., Xuan, Y., Ye, M.,; Xu, C. Global sensitivity analysis in hydrological modeling: Review of concepts, methods, theoretical framework, and applications. Journal of hydrology, 2015, 523, 739-757, DOI: http://dx.doi.org./10.1016/j.hydrol.2015.02.013.
- Köppen, W. Classification of climates and world patterns. G.T. Trewartha (Ed.), An Introduction to Climate. 1954, McGraw-Hill, New York, 225–226.
- Nietsch, S.L., Arnold, J. D., Kiniry, J.R., Williams, J.R.,; King, K.W. Soil and Water Assessment Tool Theoretical Documentation. Version 2005. 2005, College station, TX: Texas Water Resource Institute.
- Arnold, J.G, Moriasi, D.N., Gassman, P., Abbaspour K.C., White M.J., Srinivasan R., Harnal, R.D., van Griensven, A., van Liew, M.W., Kanman, N., Jha, M.K. SWAT: model use, calibration and validation. 2012, ASABE, 55(4), 1491-1508
- Arnold, J.G., Srinivasan, R., Muttiath, R.S.,; Williams J.R. Large area hydrologic modelling and assessment part I: model development. Journal of the American Water Resources Association, 1998, 34(1), 73-89.

# Thank you for your attention!

**Acknowledgments:** This research has been financially supported by General Secretariat for Research and Technology (GSRT) and the Hellenic Foundation for Research and Innovation (HFRI) (Scholarship Code: 174, 95543).